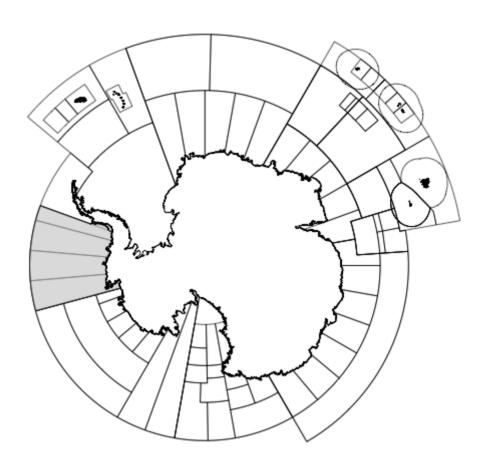


CCAMLR

Fishery Report 2018: Dissostichus mawsoni (Subarea 88.3)



Fishery Report 2018: *Dissostichus mawsoni* Subarea 88.3

Introduction

1. Research fishing for Antarctic toothfish (*Dissostichus mawsoni*) in Subarea 88.3 has been conducted by Chilean, New Zealand and Russian flagged vessels between 1998 and 2012. From 2016 to 2018 research fishing has been conducted by a Korean flagged vessel in research blocks in this subarea (Figure 1).

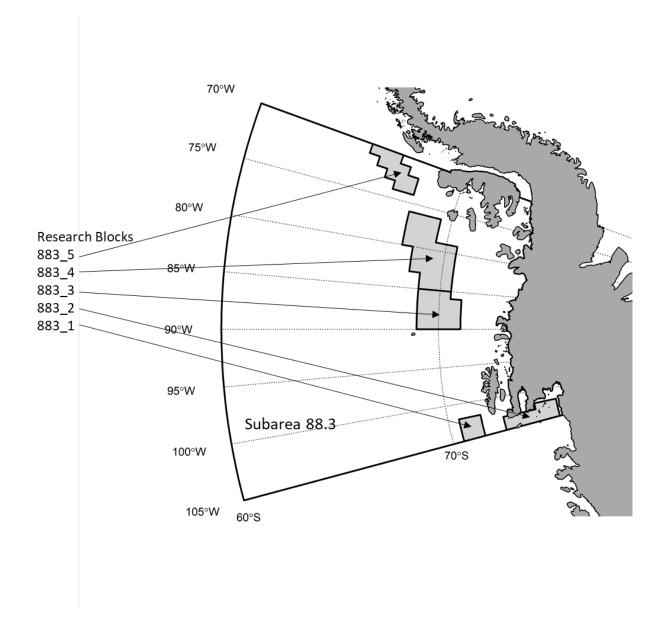


Figure 1: Location of research blocks in Subarea 88.3.

Description of the fishery

Catch and CPUE

2. The total catch reported from the research surveys that have been conducted in Subarea 88.3 is shown in Table 1.

Table 1: Catch (kg) of *Dissostichus mawsoni* and *D. eleginoides* in Subarea 88.3.

Year	D. mawsoni	D. eleginoides
1998	288	14
2005	1639	37
2011	5230	-
2012	4066	144
2016	106241	281
2017	118508	0
2018	38856	270

Illegal, unreported and unregulated (IUU) fishing

3. There is no record of illegal, unreported and unregulated (IUU) fishing activities in Subarea 88.3 between 2006 and 2018.

Tag releases and recaptures

4. A total of 1 401 *D. mawsoni* have been tagged and released; there have been no recaptures of tagged fish (Table 2). One Patagonian toothfish (*D. eleginoides*) was tagged in 2018.

Table 2: Number of tagged and released and recaptured *Dissostichus mawsoni* in Subarea 88.3.

Year	Tagging and release	Recapture
2005	8	0
2011	30	0
2012	93	0
2016	470	0
2017	597	0
2018	203	0

Length-frequency distributions of catches

5. The length-frequency distributions of *D. mawsoni* caught during research in this subarea in 2011, 2012, 2016 and 2017 are presented in Figure 2.

Inventory of age data

6. No age data are available for this subarea.

Model parameters available

7. No specific parameters are available for this subarea other than length-weight relationship for *D. mawsoni* and *D. eleginoides*.

Other sources of mortality

8. No specific parameters are available for this subarea.

Research plan summary

- 9. There had been a total of 95 research hauls and 131 tagged fish as part of surveys conducted by Chilean, New Zealand and Russian flagged vessels up to 2012. This level of research activities means that there is insufficient data to assess the toothfish stock in this subarea. The previous surveys were restricted by sea-ice. However, as the ice concentration in the west of the Antarctic is reducing, this led the Republic of Korea to propose a multi-year research plan for Subarea 88.3 starting in 2016. This research plan is in the prospecting phase and the specific objectives are to:
 - (i) explore fishable habitat and sample toothfish in the northern slope and southern shelf
 - (ii) increase the number of tagged and released fish in the fishable habitat
 - (iii) assess biomass of Dissostichus spp.

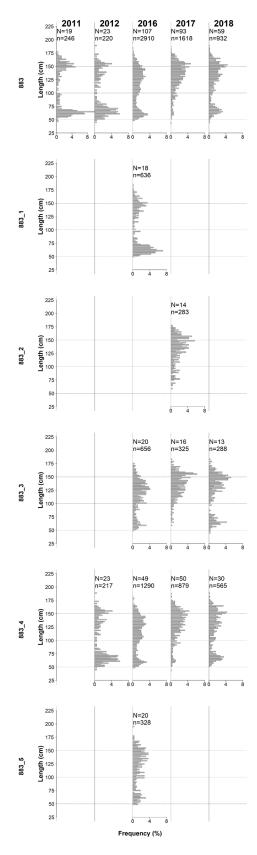


Figure 2: Annual length-frequency distributions of *Dissostichus mawsoni* caught in Subarea 88.3 in the last 10 years. The number of hauls from which fish were measured (N) and the number of fish measured (n) in each year are provided.

10. As well as providing these key data on the toothfish stock in Subarea 88.3, the research will also provide data with which to understand how the stock in this region is linked with the stocks in other management areas, in particular in Subareas 88.1, 88.2 and in Area 48.

Data collection plan

- 11. The location and depth of the start and end of every set, soaking and hauling times, number and species of fish lost at surface, number of hooks set, length of the set line, bait type, baiting success (%) and hook type will be collected according to the requirements of Conservation Measure (CM) 41-01, Annex 41-01/A. Vulnerable marine ecosystem (VME) indicator unit data and effort reports will be provided to the Secretariat in accordance with CM 22-07.
- 12. The length, weight, sex and maturity stage of up to 30 toothfish and all by-catch species will be measured from each haul. Otoliths will be collected from all toothfish sampled and will be returned to Korea to be processed for age determination and estimates of growth rates.
- 13. In addition to the above, a conductivity temperature depth probe (CTD) recording device will be attached to the longline fishing gear each set to collect water temperature and salinity with depth data. The CTDs and the data collected will be returned to Korea for data processing. Environmental data, such as wind direction, wind speed, sea-ice condition, air temperature and weather, will also be collected (see Table 3).
- 14. The research will be conducted by the Korean-flagged vessel *Greenstar*.

Table 3: Summary of research.

Category	Items
Current research phase	Prospecting
Catch limit estimation	CPUE analogy with Subarea 88.2
Stock area	Subarea 88.3: 70°W to 105°W
Fishery data	Catch, effort, VME
Biological data	Length, weight, sex, maturity, otolith
Environmental data	Water temperature, salinity, wind direction, wind speed, sea-ice condition, air temperature

Conservation measures and advice from the Scientific Committee for research fishing in 2017 and 2018

- 15. Directed fishing for *Dissostichus* spp. in Subarea 88.3 is prohibited under CM 32-02 at least until further scientific information is gathered and reviewed by the Scientific Committee and the Working Group on Fish Stock Assessment (WG-FSA).
- 16. The advice from the Scientific Committee in 2016 on this research proposal is presented in SC-CAMLR-XXXV, paragraphs 3.255 and 3.256. The Scientific Committee

recommended that the catch limits and priority for each research block should be as in 2016 should ice conditions allow. The location of the research blocks and the catch limits for 2019 and catches in 2018 are provided in Figure 1 and Table 4 respectively.

Table 4: Research catch limits in Subarea 88.3.

Research block	Catch limit (tonnes)	Catch 2018 (tonnes)
883_1	21	0
883_2	29	0
883_3	31	12
883_4	52	32
883_5	38	3

17. In 2017, the Scientific Committee recommended that the catch limits for the Korean and New Zealand joint research plan in Subarea 88.3 be endorsed for 2018 (Table 5 and SC-CAMLR-XXXVI, paragraph 3.142). The areas in Table 5 identified as P6–P10 are prospecting areas and are not defined as research blocks.

Table 5: Catch limits for *D. mawsoni* in Subarea 88.3 agreed by the Scientific Committee for 2018.

Area	Catch limit 2017 (tonnes)	Agreed catch limit 2018 (tonnes)	Conservation measure (CM) containing catch limit
883 1	21	20	No CM
883 2	29	25	No CM
883 3	31	50	No CM
P 6	n/a	30	No CM
P_6 P_8	n/a	10	No CM
883 4	52	50	No CM
P 7	n/a	30	No CM
P_9	n/a	10	No CM
883_5	38	10	No CM
P_10	n/a	10	No CM